NASA FAICS You TUDE BUBBICS IN SPACE

NASA 'trains' its astronauts in a pool... Coincidentally, in many NASA spacewalk videos, bubbles are visible moving through 'space.' Drain the pool, NASA!!



NASA'S CGI BLUNDERS

NASA has been caught time and again faking space. From stop-motion animation - to Green screen glitches to bad Photoshop – to countless CGI planets and images.






Photoshop levels reveal composited image of earth AS11-44-6642

Footage shows Neil Armstrong and crew discussing how to FAKE the famous view of earth using the shape of the window.

NASA'S BUDGET **52 MILLION** A DAY

... and all we get is a lot of CGI.





NASA is really bad at faking it... All we have to do is be willing to investigate, and admit we were conned.

"NOBODY IN HUMAN HISTORY, AS FAR AS I KNOW, HAS THOUGHT THE WORLD WAS FLAT."



RESOURCES

The best tool and resource is the FLAT EARTH SUN. **MOON & ZODIAC** *CLOCK* app.





• Within the app, quickly find the best documentaries, short videos, and FAOs.

WEBSITES

www.TheFlatEarthPodcast.com www.StopLookThink.com www.Jeranism.com www.TestingTheGlobe.com

WHO WE ARE

A community of diverse. free thinking people, coming

together to challenge the globe earth lie, and share the fact that we live on a flat, stationary plane. We are reclaiming our ability to think for ourselves to discover where we really live. And face what this revelation actually means.





- This FLAT EARTH DISC IN SPACE image is pushed by controlled opposition, like the Flat Earth Society.
- It is at the top of GOOGLE's search results, to look ridiculous, and discourage research.
- NO Flat Earther actually believes this is where we live!



- This is a very close representation of where where we actually live. Based on an ancient map from 1587.
- The flat earth plane or realm is scientifically possible, unlike planets and stars, floating in a scientifically impossible space vacuum.

Except every single culture and religion prior to NASA









POINT YOUR CAMERA **PHONE** at this QR CODE.





ER IS A NATURAL LEVEL

No curvature is ever detected over bodies of water. All liquids, when undisturbed, are always flat. This is what we observe.



The FAA assumes a flat earth when training pilots using their Target Generation Facility. An airplane traveling 500 mph would have to compensate for a drop of 2,777 ft every minute to maintain cruising altitude and not fly off into "space."

ZE SCIENCE SAYS IT'S STATIONARY

† Every scientific experiment has proven earth is completely stationary. The sun, moon and stars move around polar center above us.

- RESEARCH
- North Star
- Michelson-Morley
- Sagnac Experiment
- Airy's Failure



IS AI WAYS FYE LEVEL

★ High altitude balloon footage without a fish-eye or GoPro lens always shows a flat earth.



Balloon Footage

Je See too far


The Mt. Canigou in France is seen 175 miles away - according to the curvature formula of earth (8" x mi2), the peak should be 3,000 feet below the horizon. Infrared is very revealing!

Mt. Canigou (175 mi)



be here on a Curved Earth

*Mt. Peak should



INFRARED FOOTAGE

On a Flat Earth

PLANE FLIGHTS

† Flights make fuel stops every day that make no sense on a globe. But, make perfect sense on a Flat Earth.








Ietstreams: Globe Earth vs Flat Earth. Which one makes more sense?





GLOBE

FLAT EARTH

NRGY

The Sun is not millions of miles away. We can trace the angle of sunrays back to their source

above the clouds. The sun is clearly **NOT 93** million miles away, but rather relatively close.



GRAVITY IS MAGIC!

🖈 Gravity is a theory easily explained by **DENSITY and BUOY-**ANCY. It was needed to justify everything being pulled to the center of a spinning ball – that's 3 sextillion pounds of water.



BOATS OVER THE CURVE?

🛨 The introduction of the Nikon P900 was a real problem for the supposed curve of the earth. Just ZOOM IN!

